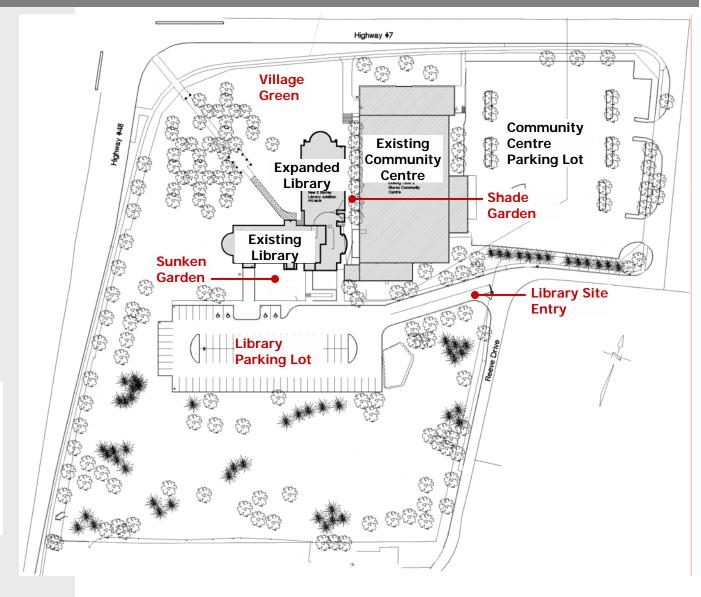
Site Plan Application Report

Development Services Committee

May 17, 2005

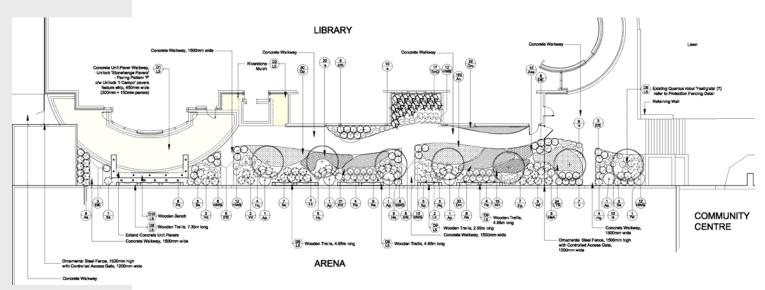


Site Plan



- Meetings With Neighbours
- Improved Site Entry
- Enlarged Parking Lot
- Sod and Concrete Walks

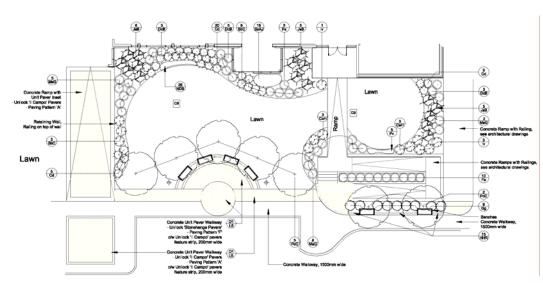
Site Plan - Gardens



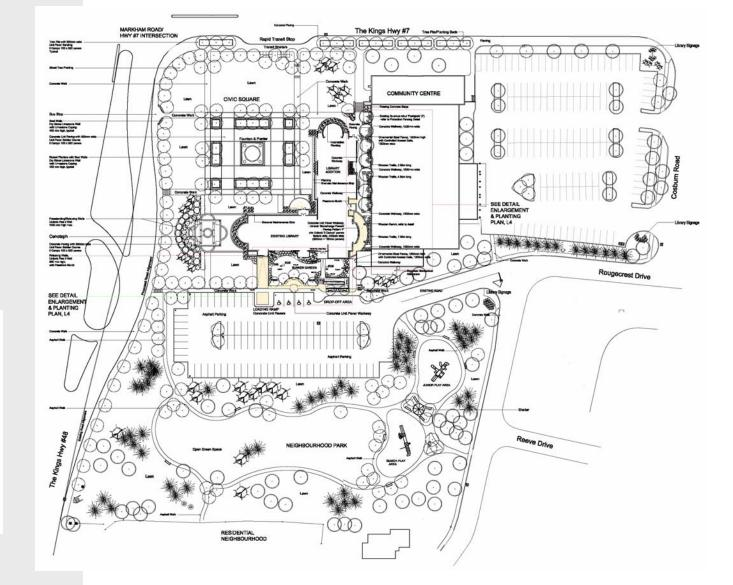
Shade Garden

- Building Landscaping

Sunken Garden

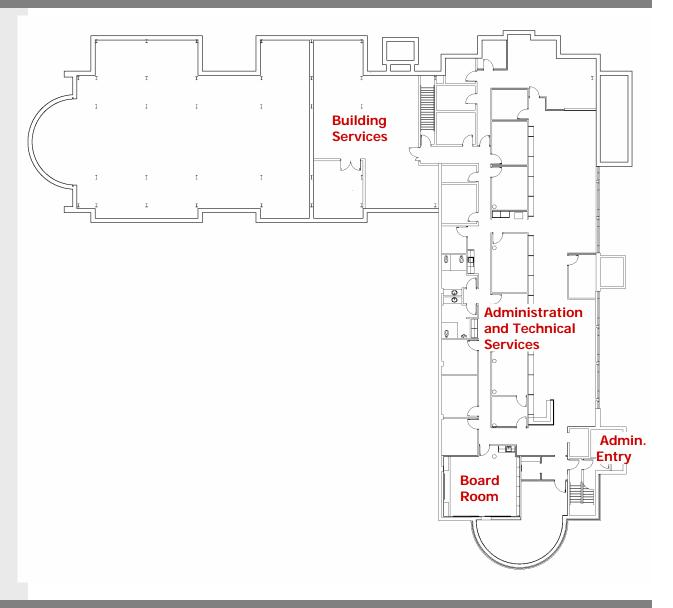


Site Plan - Master Plan

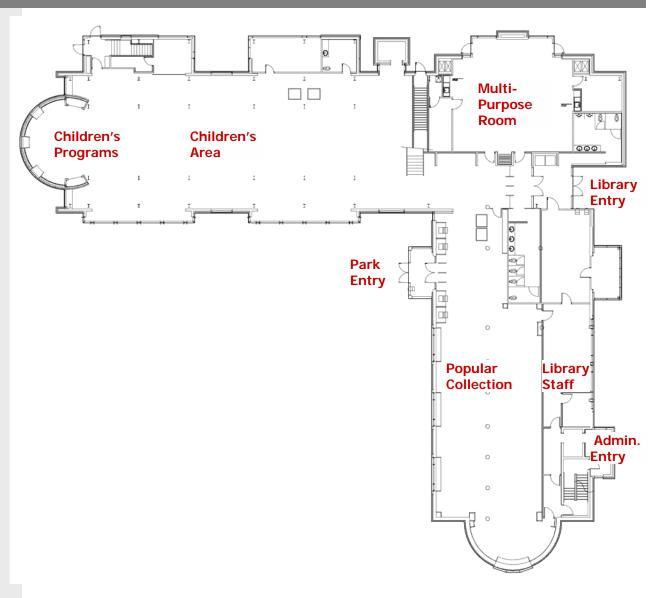


- Draft Site Landscape Master Plan
- Village Green
- Cenotaph
- Children's Play Areas
- Links to other elements
 - Rapid Transit Stop
 - Highway 48
 - Houses to the south

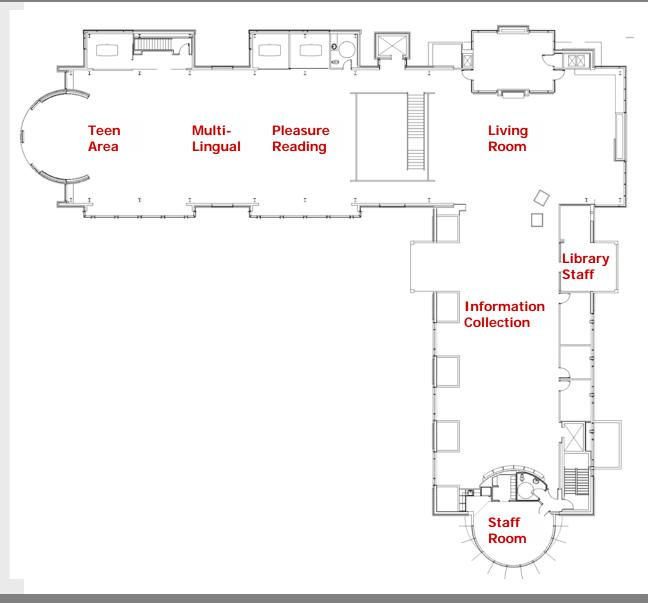
Lower Level Plan



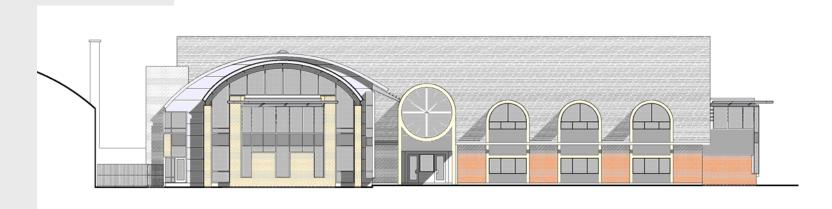
Ground Floor Plan



Upper Level Plan



Building Elevations



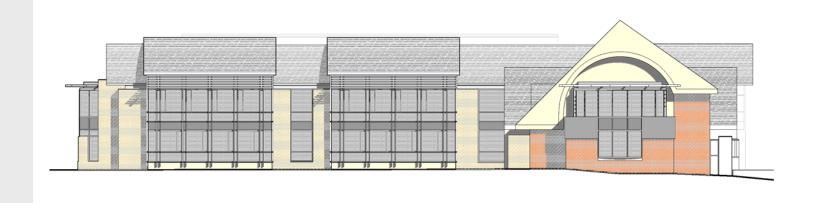
North Elevation



Building Elevations



East Elevation



West Elevation