Civic Mall Preliminary Design Concept

DSC June 10, 2008

Janet Rosenberg Associates



Civic Mall Design Approach

- Markham and York Region Councils endorsed the design principles and key design elements for the Civic Mall in February 2008
- •JRA was retained by the Town to prepare a "Design Vision" for the Civic Mall based on the "Shared Space Rapidway" Concept
- •The Technical Working Group, YRRTC and YRT have met regularly to address design and operational considerations
- •The Civic Mall Design Vision was received positively by the Markham Centre Advisory Committee in May 2008



YRRTC RAPIDWAY Construction Schedule

- Preliminary engineering work on Phase 1 of the Rapidway is well advanced
- Construction of the Rapidway will start this fall and is anticipated to be completed in Spring 2009
- •The Rapidway and Park Component of the Civic Mall were designed as a "seamless environment"
- Construction on the Rapidway and Park Component could occur independently or concurrently









Objectives

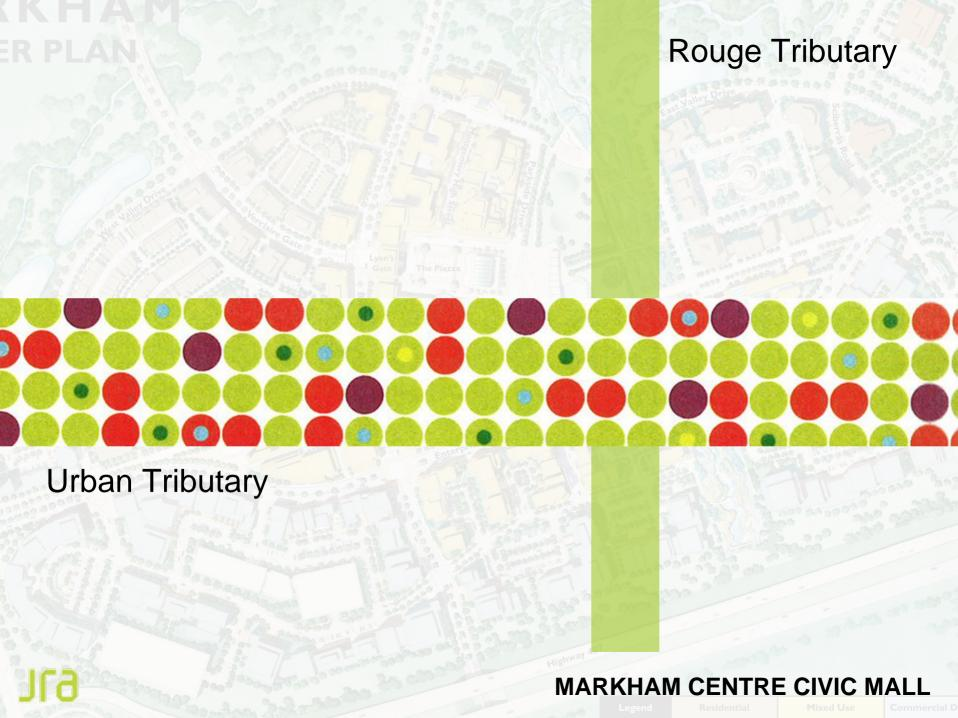
- Develop a high quality and safe public realm designed to accommodate safe movement of pedestrians, transit and alternative modes of transportation such as bicycles.
- Create a high quality, cohesive and contemporary environment from end to end, building face to building.
- Create an adaptive concept that can accommodate changes to adjacent land use both in the short term and long term.
- Create a flexible environment that responds to adjacent and surrounding land use.
- Create an urban outdoor living room for the community of Markham Centre.



Design Guidelines

- Accommodate pedestrians, cyclists and public transit with high priority given to all modes of movement.
- Promote safety between all users by encouraging eye contact and respect between all modes of transportation (20km/h) while reducing the need for signs and roadway markings.
- Communicate transit routes through the tactile, colour and pattern changes in surfacing.
- Connect into a larger open space network and be an extension of adjacent land uses.
- Address the concerns of stakeholders and users while remaining consistent with Markham Centre vision.
- Allow for flexible programming that encourages activities such as outdoor cafes, seating areas, seasonal festivals and other activities that public space users create.
- Allow trees to reach maturity by specifying species tolerant of urban conditions and planting them in unconfined spaces that allow maximum root growth.
- Incorporate principles of universal accessibility and crime prevention.











URBAN FOREST PRECEDENT- CENTRAL PARK NYC





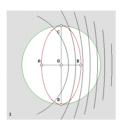





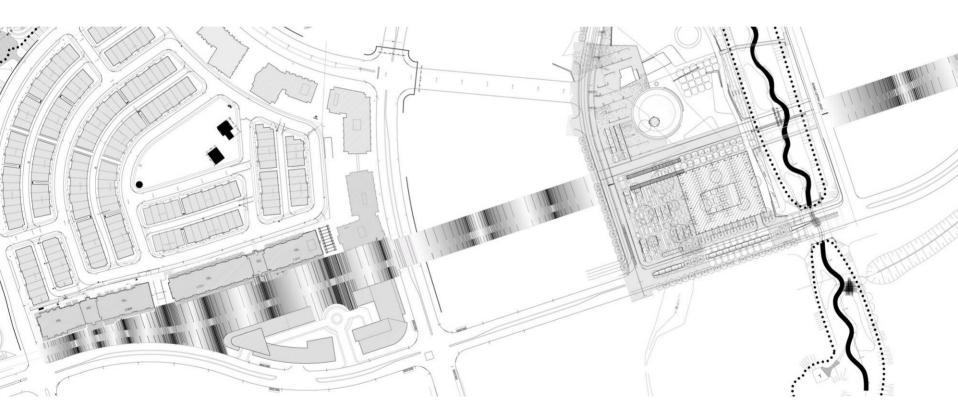




Doppler Effect Patterning Reflects Patterns of Usage

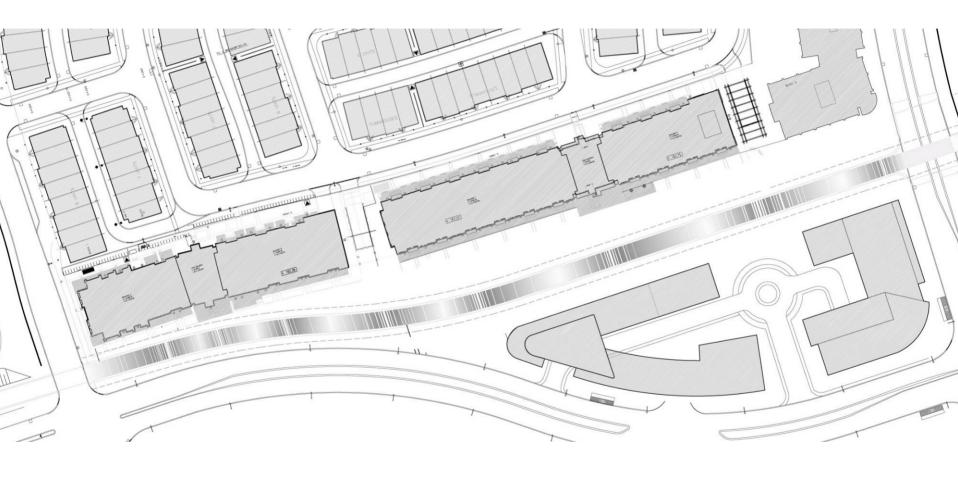









CONCEPT DEVELOPMENT - ELEGANT PAVING PATTERN













CONCEPT DEVELOPMENT - PLANTING ISLANDS & WATER FEATURES





Rouge Tributary



Urban Tributary



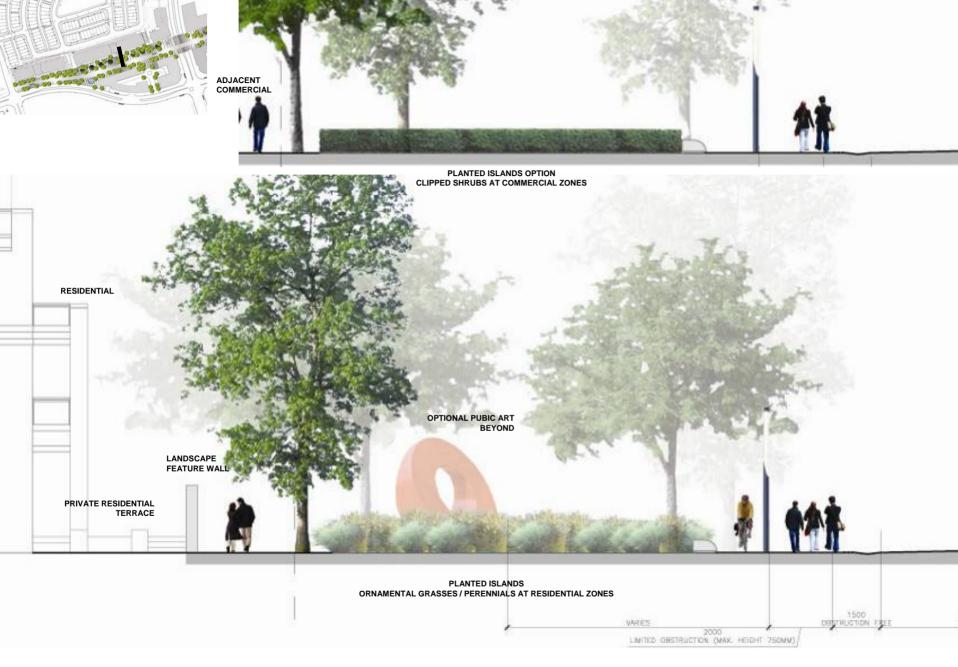














SECTION IN RESIDENTIAL ZONE AT PLANTING ISLAND





SECTION AT ENTERPRISE BLVD.





PLAN VIEW AT ENTERPRISE BLVD.





SECTION AT ENTERPRISE BLVD.





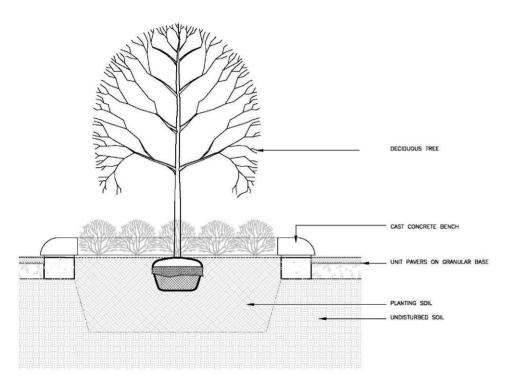


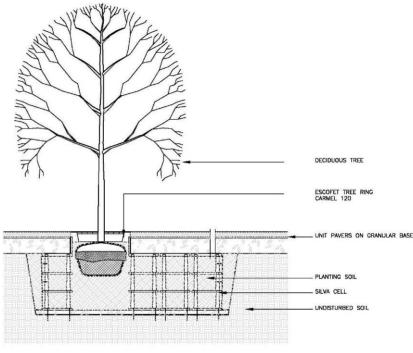






DECIDUOUS TREES – SEASONALITY & VARIETY OF FOREST CANOPY





TREE PLANTING IN CIRCULAR BENCH

N.T.S. TREE PLANTING IN SILVA CELL

N.T.S.















SITE FURNISHINGS





Next Steps

- •Endorse the "design concept" as the basis for completion of the final design and preparation of construction documents for the YRRTC Rapidway
- •Authorize staff to bring back a memorandum of understanding on the capitalization, construction, operation and maintenance of the Civic Mall Rapidway in association with YRRTC
- Authorize staff to retain JRA to proceed with further detailed design work, cost estimating and phasing options associated with construction of the Phase 1 Park Component of the Civic Mall
- •Report back to Council in the fall of 2008 on the capitalization, construction, operation and maintenance of the Park Component of the Civic Mall

