











## Warden Avenue

#### **Road Improvements**

16th Avenue to Major Mackenzie Drive

#### **Project Update**

Town of Markham June 1, 2010

## Agenda

- Project Background
- □ Town of Markham Council Resolution
- Road Design
- Streetscaping
- Construction Phasing
- Public Consultation
- Schedule
- Questions/Discussion



## Project Background

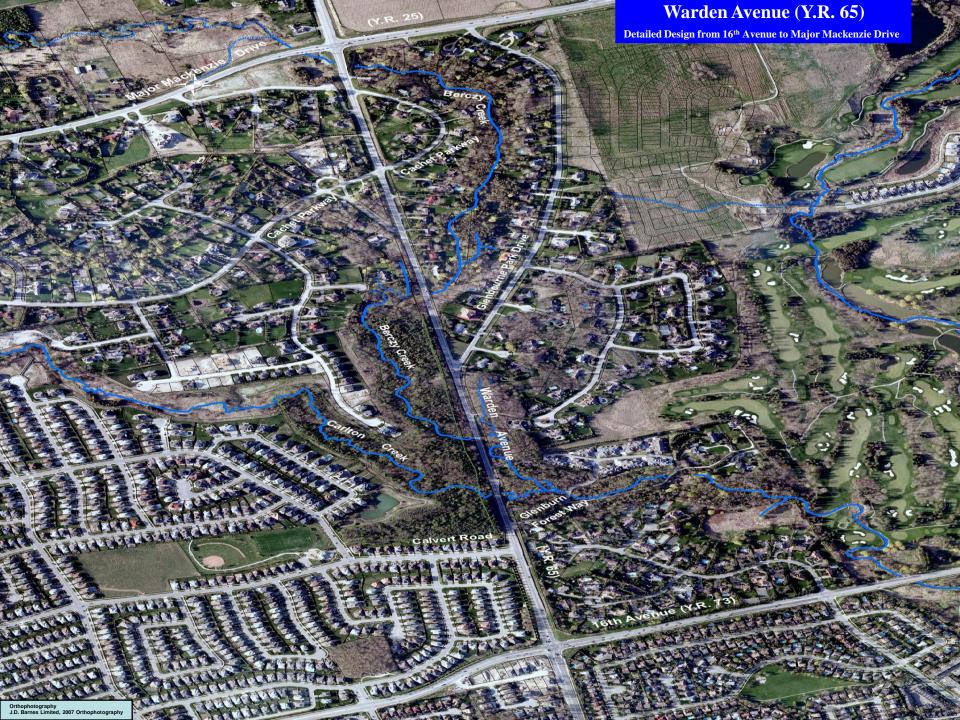
- June 1999: Environmental Assessment Study Steeles Avenue to Major Mackenzie
- May 2001: Environmental Study Report Recommended improvements to address traffic demands.
- □ April 2002: Ministry of Environment clearance for construction.
- □ August 2005: Construction Highway 407 to Apple Creek
- May 2006: Construction McPherson to Highway 407
- Section 16<sup>th</sup> Avenue to Major Mackenzie Last Phase



#### Markham Resolution

- □ Council endorsed EA June 26, 2001
- Review continuous centre left turn lane
- Minimize impact on woodlot and creeks
- Enhanced landscaping
- Sidewalks
- □ Town review plans
- Public meetings





## New Road Design Elements

- Added lanes with curbs on both sides of road
- Realignment of Glenbourne Park Drive Intersection
- Storm sewers
- 3 new bridges
- Sidewalks and Multi-Use Paths (east side)
- Noise Barriers (determined locations)
- Streetlighting
- Provisions for future traffic or pedestrian control signals
- □ Streetscaping (Municipal Streetscape Partnership)

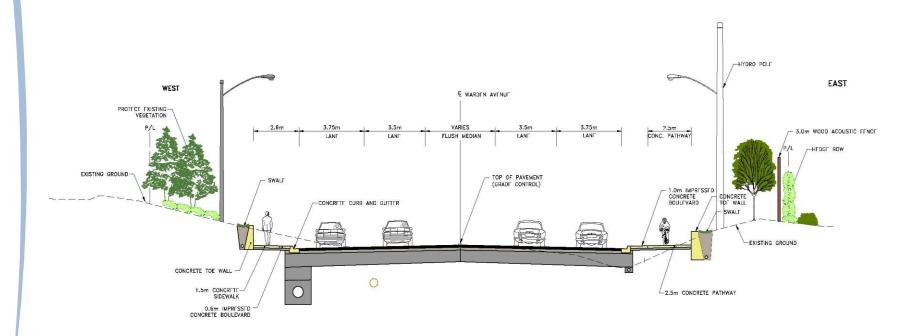


## Road Design Does Not Include

- Sidewalk on the west side (Calvert Road to Cachet Parkway)
- Continuous Centre Turn Lane
- □ Any work at the 16<sup>th</sup> Avenue Intersection
- □ Any work at the Major Mackenzie Drive Intersection



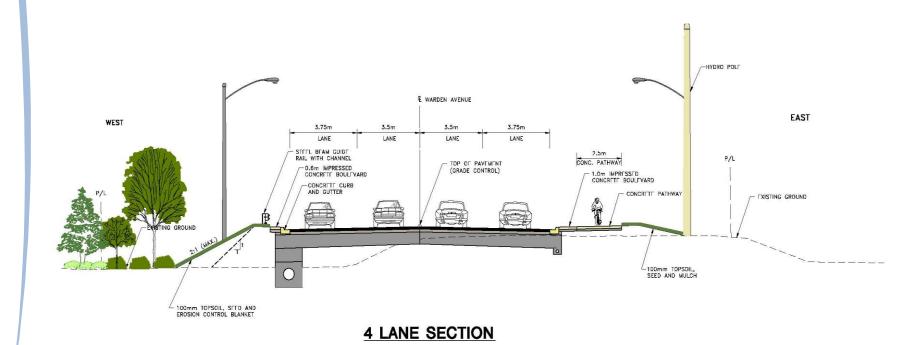
#### **Five Lane Section**



**5 LANE SECTION** 

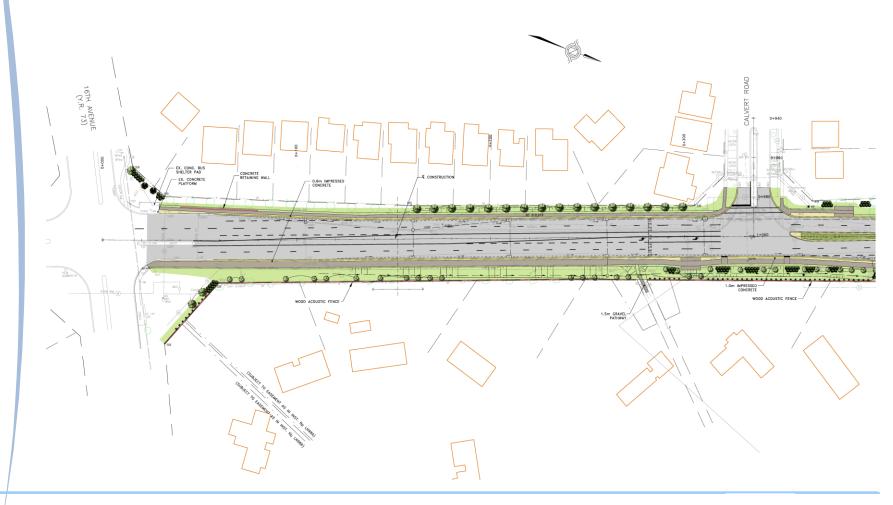


#### Four Lane Section





# Roadway – 16<sup>th</sup> Avenue to Calvert





# Roadway – Calvert to Glenbourne



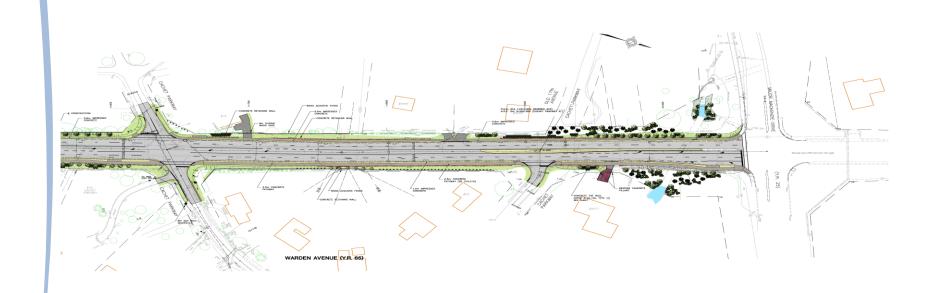


# Roadway – Glenbourne to Cachet





## Roadway – Cachet to Major Mac.



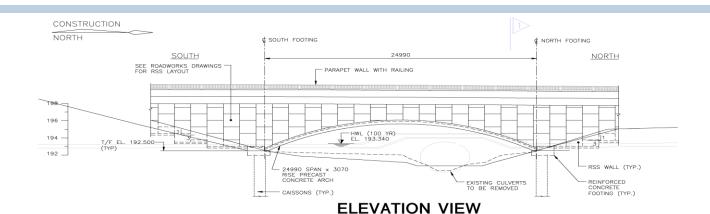


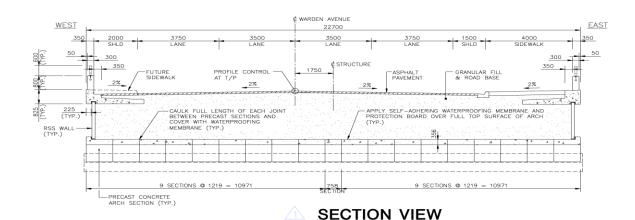
#### Intersection – Glenbourne Park Drive





# Typical Bridge Arrangement







#### **Noise Barriers**

- □ Traffic Noise assessment completed in November 2008
- Noise barriers recommended in 5 general locations
- Mitigation for about 20 homes
- □ Barrier heights up to 3.0m in special cases
- Installed along property line & owned and maintained by Region

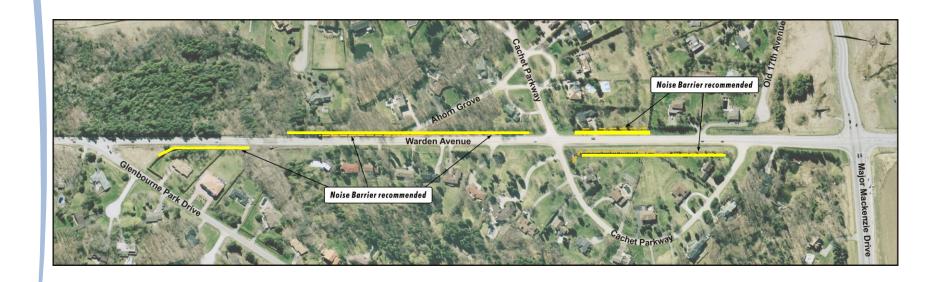


### Noise Barrier – 16<sup>th</sup> Ave to Glenbourne





## Noise Barrier-Glenbourne to Major Mac

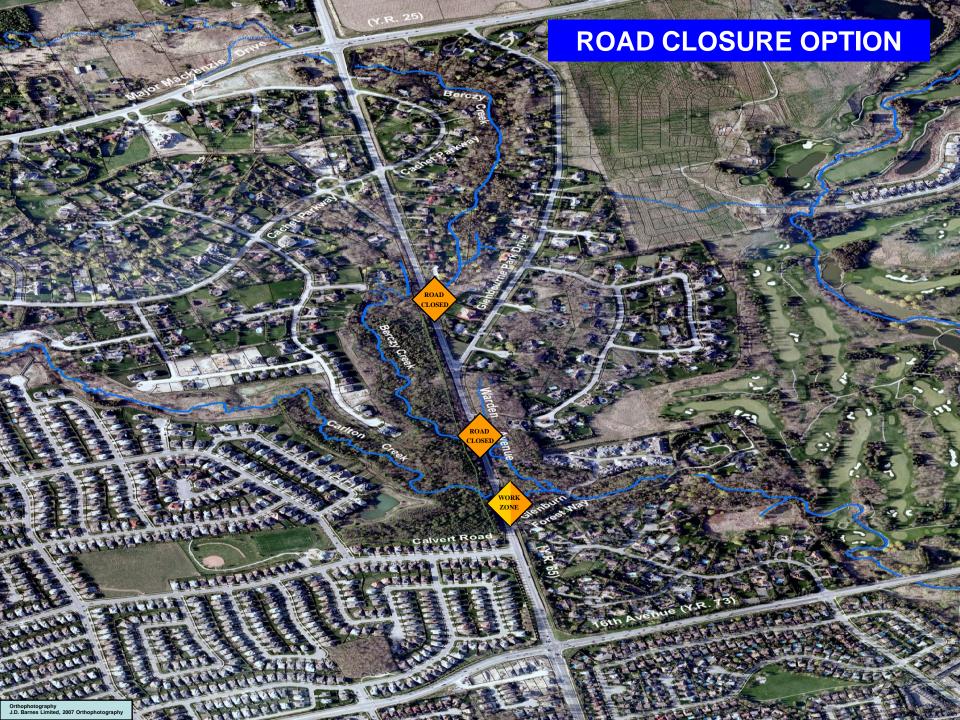




### **Construction Phasing**

- Clearing and removals
- 2. Start with road work on the west side of Warden
- 3. Bridge work (May to November 2011)
- 4. Complete west side road work
- 5. Commence road work on the east side of Warden
- 6. Complete east side road work
- 7. Streetscape work





## Public Impact

- □ Traffic management plan
- Region considering temporary road closure option
- Local access during any temporary road closure
- □ Emergency vehicle access at all times
- Resident contact maintained



### Project Schedule

- Property Acquisition March 2009
- Public Meeting March 2009
- Relocate Utilities July 2010 to Fall 2010
- □ TRCA Permit July 2010
- MNR Permit Fall 2010
- □ Tender Late Fall 2010
- □ Construction Start Late Fall 2010 or Spring 2011
- □ Anticipated Completion Fall 2012 or Fall 2013 (without road closures)



### Questions?

# Thank you

