



## **CITY OF MARKHAM**

## STREETSCAPE BEAUTIFICATION PROGRAM

#### **Presented by:**

David Plant, Manager Parks Operations Matthew Busato, Supervisor, Parks Operations

April 3, 2017





### Opportunities for Improvement City streetscape barrels on private property







### **Opportunities for Improvement**

### Victoria Square, Kennedy Road, Middlefield Road







### **Opportunity For Improvement**

40 planters deployed along Denison Street need to be redeployed due to vandalism.







### Opportunities for Cost Efficiencies Bur Oak Islands, Corner and Window Beds.



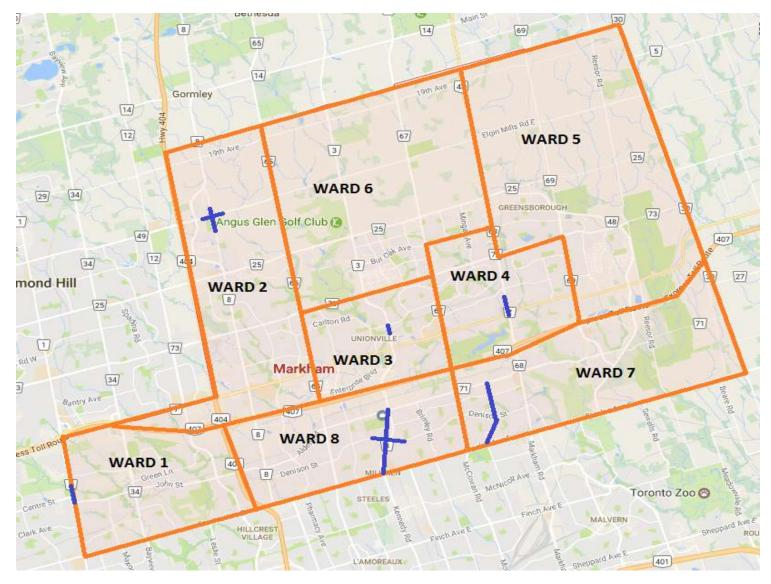




#### **Current City Maintained Streetscapes by Ward**

\_\_\_\_\_

BUILDING MARKHAM'S








### Proposed New Streetscape Program Redeployment To High Impact Locations


Beautification of high impact locations for all 8 Wards City-wide, using large self watering planters \*\* show within location images as red flowers



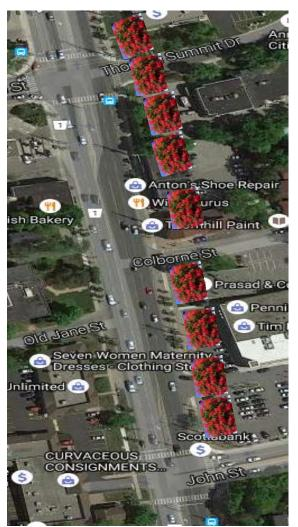




#### **Bayview Avenue and John Street**




#### Yonge Street








## Elgin Mills Road and Victoria Square Boulevard




## Cathedral High Street and Reflection Road



Major Mackenzie Drive and Woodbine Avenue



Culvert Road and Woodbine Avenue







## Enterprise Boulevard and Warden Avenue



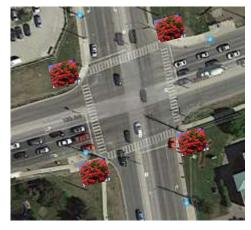
## Kennedy Road and 16<sup>th</sup> Avenue


## Ward 3

Kennedy Road and Unionville Gate

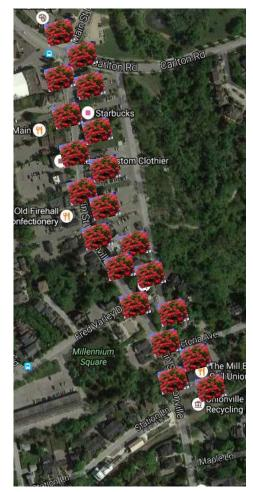


Warden Avenue and 16<sup>th</sup> Avenue





#### Main Street Unionville







#### 9th Line and Highway 7



#### Bur Oak Avenue and Markham Road




## Ward 4

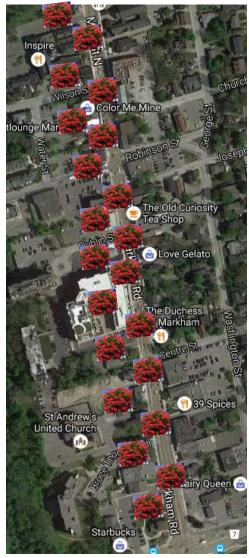
Mingay Avenue and Bur Oak Avenue



#### McCowan Road and Bur Oak Avenue



#### Main Street Markham








Greensborough Village Circle

#### Bur Oak Avenue and 9<sup>th</sup> Line



#### Bur Oak and Markham Road

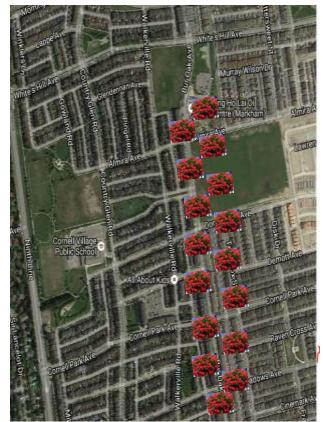




#### 9<sup>th</sup> Line and Hwy 7




#### Bur Oak Avenue Business Area








Bur Oak Avenue and Markham Rd Bur Oak Avenue and McCowan Road






Major Mackenzie Drive and McCowan Road




Mingay Avenue and Bur Oak Avenue




#### Kennedy Road and 16<sup>th</sup> Avenue



Warden Avenue and 16<sup>th</sup> Avenue




Castlemore Avenue and Kennedy Road








#### Copper Creek Drive and Box Grove By-Pass




## Markham Road and Denison Street



## Ward 7


Middlefield Road and Highglen Avenue



## Boxwood Crescent and 14<sup>th</sup> Avenue



Middlefield Road and Denison Street



McCowan Road and 14<sup>th</sup> Avenue







## McCowan Road and 14<sup>th</sup> Avenue



## Denison Street and Kennedy Road




## Ward 8


Denison Street and Warden Avenue



Alden Road and 14<sup>th</sup> Avenue



## Woodbine Avenue and York Tech Drive



Birchmount Road and 14<sup>th</sup> Avenue






#### **Current City Maintained Streetscapes by Ward**

\_\_\_\_\_

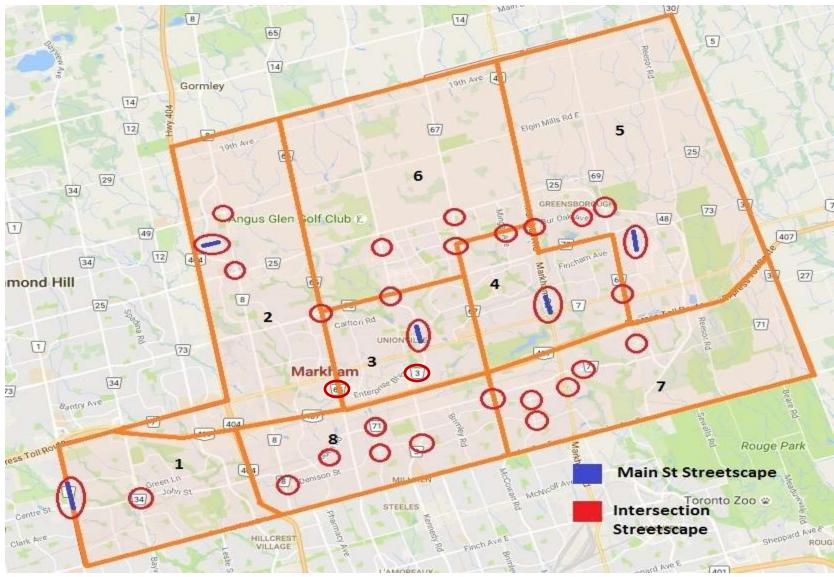
BUILDING MARKHAM'S







#### **Proposed City Streetscapes by Ward**







 Revise the current City deployment of traditional elements in areas of identified opportunity in favor of Citywide large self watering planters at high impact intersections

TI BUILDING MAR

- Continue deployment of materials on historic main street areas to allow beautification within the space limitations
- Add traditional streetscape elements in 2 newly identified business districts.
- Discontinue current deployment of barrels from private businesses.
- Offer surplus barrels and baskets to Sustainability and Recreation for Community gardens and camps.
- Operating costs will be monitored in 2017 with any savings being redirected to gateway beautification in 2018 aligning with future gateway master plan.





# Thank-You