

# Corporate Services Commission

Event Code: 2014-248

# COMMUNITY EVENT-WORK ORDER ROAD USE NOTIFICATION

Event Name: Night It Up

Event Date: July 11, 2014 - June 13, 2014

Delivery by: Contractor

## ORGANIZATION INFORMATION

Name: Stephen KassimDay Tel: 416-930-5745Title: Vice ChairpersonEve Tel: 416-930-5745Host Organization: PUYOCell Tel: 416-930-5745

Address: 91 Whistle Post Street Fax:

City, Province Toronto, Ontario Email: Stephen.kassim@power-unit.org

Postal Code M4E 3W7 Web:

## ROAD USE CONTACT INFORMATION

Day Prior: Stephen Kassim Phone number: 416-930-5745

Day of Event: Stephen Kassim Cell number: 416-930-5745

## **ROADS INVOLVED**

This event will utilize the following roads:

• Town Centre Blvd between Wallis Way and Cox Blvd - both sides

#### Date, time and location of the event

Road Closure Date(s)			Time(s) Required	
	From:	To:	Hours - From	Hours - To
1	Friday, July 11, 2014	Friday, July 11, 2014	6:30 ☐ am ⊠ pm	11:59 □ am ⊠ pm
2	Saturday, July 12, 2014	Saturday, July 12, 2014	2:30 ☐ am ⊠ pm	11:59 ☐ am ⊠ pm
3	Sunday, July 13, 2014	Sunday, July 13, 2014	2:30  □am  □pm	8:00 ☐ am ⊠ pm
Road Set-up Time: 6:30pm – July 11, 2014			Road – Tear Down Time: midnight	
Road Set-up Time: 7:00 am – July 12, 2014			Road – Tear Down Time midnight	
Road Set-up Time: 7:00 am – July 13, 2014			Road – Tear Down Time: 8:00 pm	

Event Location: Civic Centre Parking Lot

#### **DETOUR OR ALTERNATE ROUTE**

- 1. From Warden Ave go west on Apple Creek Drive to Woodbine Ave
- 2. From Hwy 7, north onto Roddick Rd and east to Cox Blvd

# BARRICADE(S) DROP OFF LOCATION(S) & QUANTITY

- 1. (4) @ Cox Blvd & Town Centre Blvd
- 2. (2) @ entrance of Markham Civic Centre at Town Centre Blvd / Cox Blvd
- 3. (2) @ Wallis Way & Town Centre Blvd
- 4. (4) @ south of Apple Creek Blvd & Town Centre Blvd
- 5. (35) @ parking lot drop off at the Civic Centre parking lot on Thursday, July 10 @ noon
- **6.** TC 54 = (see map)

## "ROAD CLOSED AHEAD" SIGNAGE - LOCATION(S)

- 1. Hwy 7 and Town Centre Blvd eastbound and westbound on Hwy 7
- 2. Town Centre Blvd & Apple Creek Blvd eastbound and westbound on Apple Creek
- 3. Circa Drive and Cox Blvd

# Road Close Signage - Yes

- 1. Town Centre Blvd at Cox Blvd
- 2. Town Centre Blvd at Apple Creek
- 3. Wallis Way & Town Centre Blvd

YRP at Cox Blvd / Town Centre Blvd YRP at Apple Creek / Town Centre Blvd

## **PYLONS & SAFETY VESTS**

Quantity required: Pylons: 40 Vests: 25

#### MUNICIPAL PARKING LOTS INVOLVED

Use of Municipal Parking Lot Yes

Parking Lot Location: Civic Centre & other businesses Time of Use: duration of event

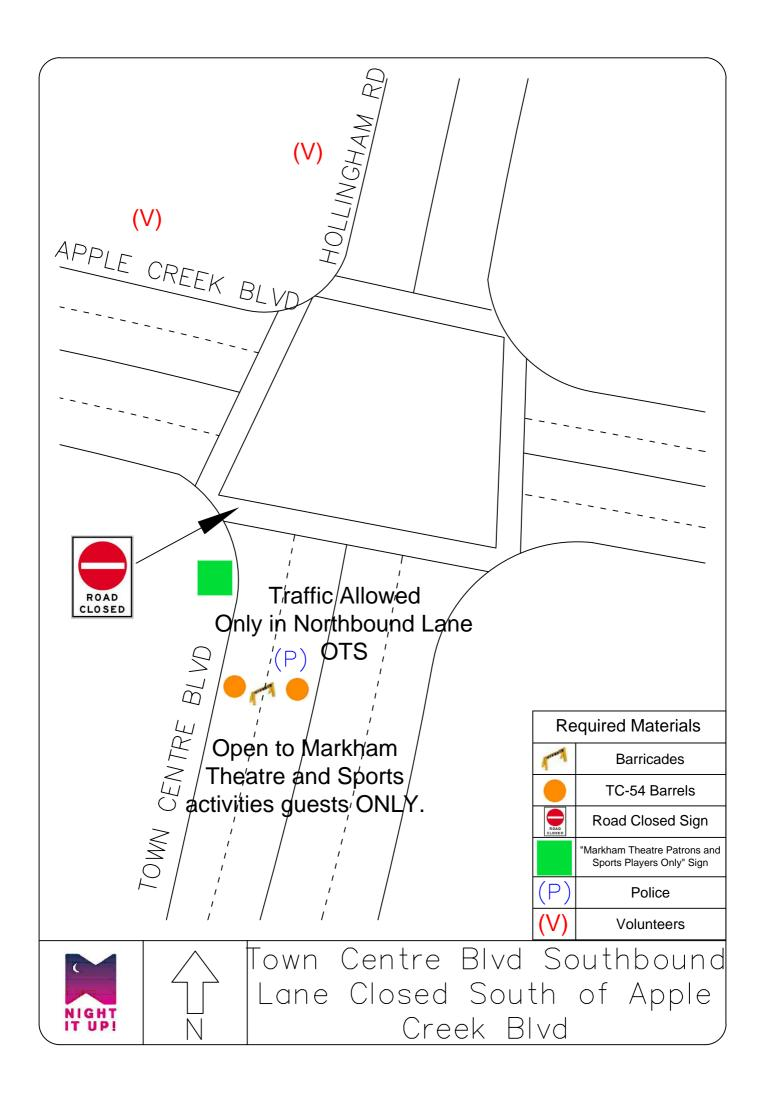
#### **REGIONAL & PROVINCIAL ROADS**

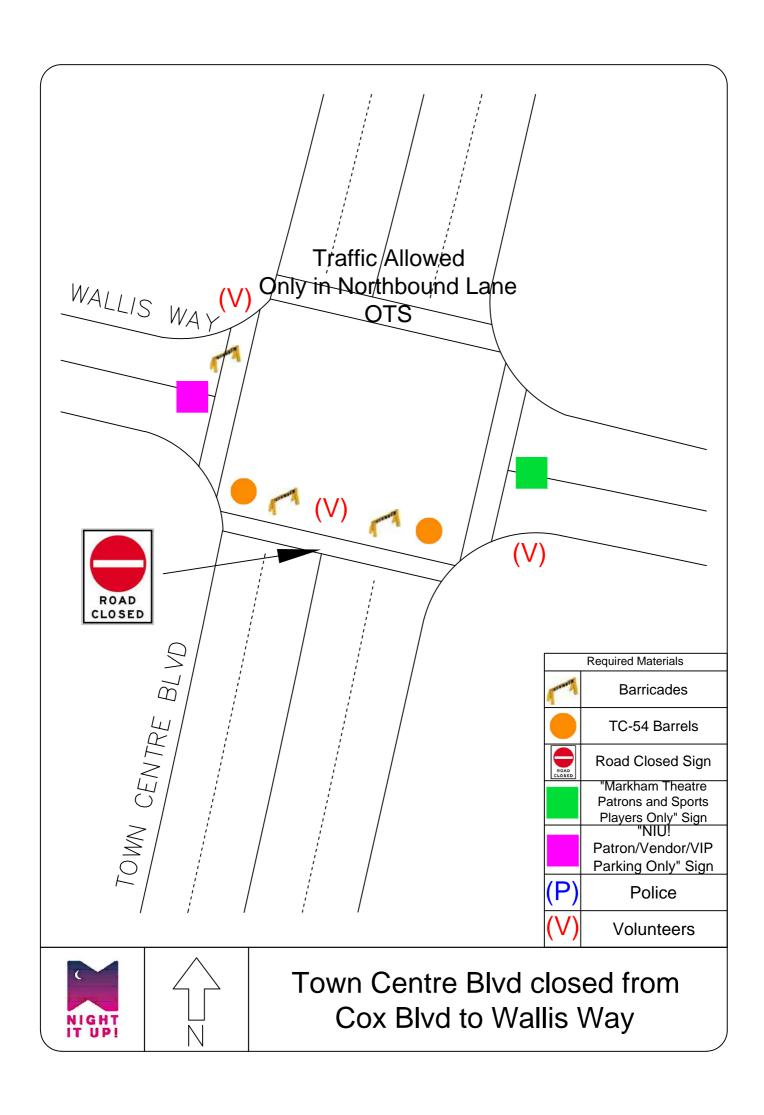
Use of regional or provincial roads:

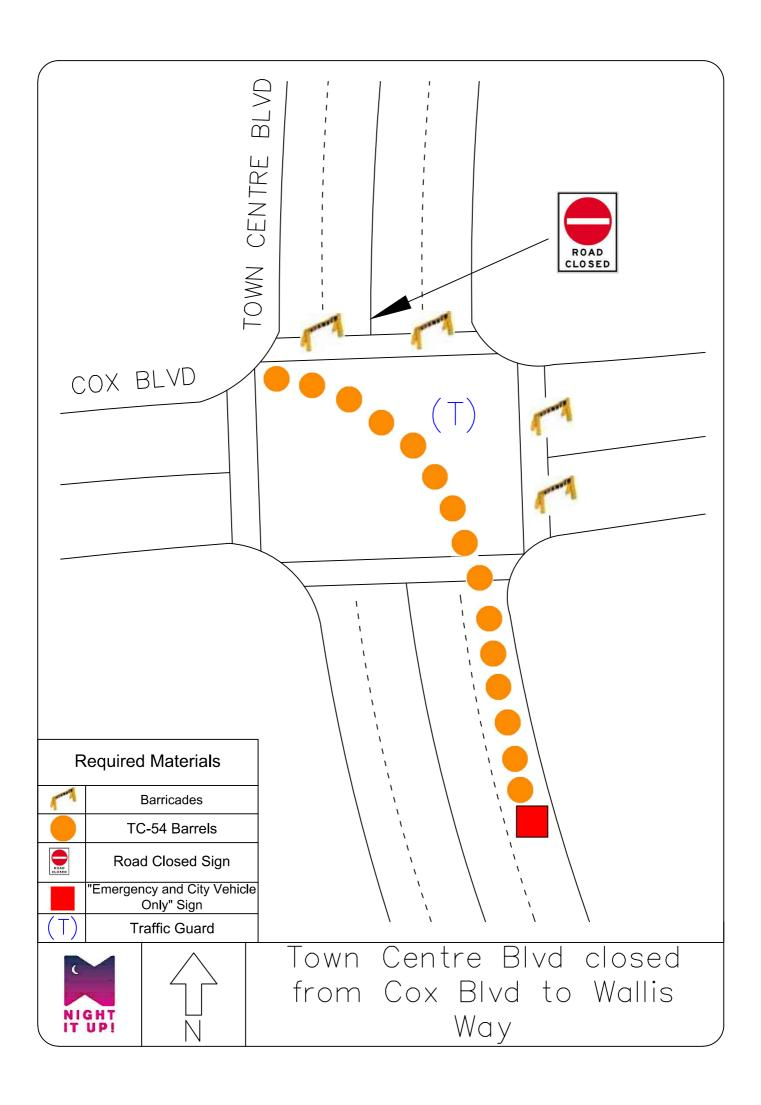
No

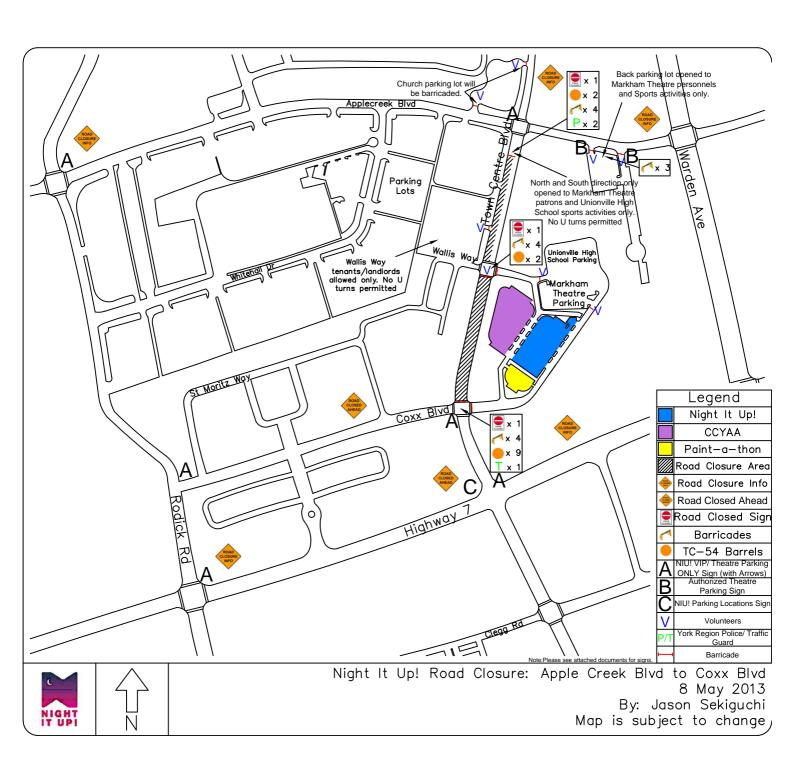
#### **APPROVAL LEVELS**

- 1) Road use that is contained to City of Markham roadways requires approval from the following group(s):
  - Clerks Department
    - Road use is contained within a specified area in which there is a minimum number of homes involves
  - Council Approval
    - o Main traffic is interrupted
- 2) Road Use that occurs within the right-of-way of a regional road requires:
  - York Region Transportation & Works Department Permit
- 3) Road Use that occurs within the right-of-way of a provincial road:
  - Ministry of Transportation / Road Work Scheduling & Coordination Unit









# **Road Closure Times**

# Apple Creek Blvd & Town Center Blvd

Friday – 6PM to 12AM Saturday – 2PM to 12AM Sunday – 2PM to 10PM

# Wallis Way & Town Center Blvd

Friday – 6PM to 12AM Saturday – 2PM to 12AM Sunday – 2PM to 10PM

# Cox Blvd & Town Center Blvd

Friday – 6PM to 12AM Saturday – 2PM to 12AM Sunday – 2PM to 10PM