

Development Services Public Meeting Agenda

Meeting No. 8 | April 30, 2024 | 7:00 PM | Live streamed

Members of the public have the option to attend either remotely via Zoom or in-person in the Council Chamber at the Civic Centre

Members of the public can participate by:

1. VIEWING THE ONLINE LIVESTREAM:

Council meetings are video and audio streamed at: https://pub-markham.escribemeetings.com/

2. EMAILING A WRITTEN SUBMISSION:

Members of the public may submit written deputations by email to clerkspublic@markham.ca.

Written submissions must be received by 4:00 p.m. the day prior to the meeting.

If the deadline for written submission has passed, you may:

Email your written submission directly to Members of Council; or

Make a deputation at the meeting by completing and submitting an online <u>Request to Speak Form</u>
If the deadline for written submission has passed **and** Council has finished debate on the item at the meeting, you may email your written submission directly to <u>Members of Council</u>.

3. REQUEST TO SPEAK / DEPUTATION:

Members of the public who wish to make a deputation, please register prior to the start of the meeting by: Completing an online *Request to Speak Form*, or,

E-mail clerkspublic@markham.ca providing full name, contact information and item they wish to speak on. If you do not have access to email, contact the Clerk's office at **905-479-7760** on the day of the meeting. *If Council or Committee has finished debate at the meeting on the item, you may email your written submission directly to Members of Council.

The list of *Members of Council is available online at this link*.

Alternate formats for this document are available upon request.

Closed captioning during the video stream may be turned on by clicking the **[cc]** icon located at the lower right corner of the video screen.

Note: As per Section 7.1(h) of the Council Procedural By-Law, Council will take a ten minute recess after two hours have passed since the last break.





Development Services Public Meeting Agenda

Meeting Number: 8

April 30, 2024, 7:00 PM - 9:00 PM

Live streamed

All Members of Council
Development Services
Chair: Regional Councillor Joe Li

Pages

- 1. CALL TO ORDER
- 2. DISCLOSURE OF PECUNIARY INTEREST
- 3. DEPUTATIONS
- 4. REPORTS
 - 4.1 PUBLIC MEETING INFORMATION REPORT, MYTERMS (ARASH FAZELIPUR AND SOMAYEH BADALI) AT 28-32 KIRK DRIVE, APPLICATION FOR A ZONING BY-LAW AMENDMENT, TO PERMIT FOUR (4) SINGLE DETACHED DWELLINGS AT 28-32 KIRK DRIVE, FILE NO. PLAN 24 161084 (WARD 1) (10.5)

H. Miller, ext. 2945

5. ADJOURNMENT

2



Development Services Commission PUBLIC MEETING INFORMATION

Date:	Tuesday, April 30, 2024			
Application Types:	Zoning By-law Amendment (the "Application")			
Owner:	MYterms (Arash Fazelipur and Somayeh Badali) (the "Owner")			
Agent:	JKO Planning Services Inc. (Jim Kotsopoulos)			
Proposal:	The development of four single detached dwellings (the "Proposed Development")			
Location:	East of Yonge Street and south of Langstaff Road East, municipally known as 28 and 32 Kirk Drive (the "Subject Properties")			
File Numbers:	PLAN 24 161084		Ward:	1
Prepared By:	Hailey Miller, ext. 2945 Planner II, West Planning District			
Reviewed By:	Daniel Brutto, MCIP, RPP Acting Development Manager, West District	Stephen Lue, MCIP, RPP Senior Manager, Development		

PURPOSE

This preliminary information pertains to the Application submitted by the Owner and contains general information on the applicable Official Plan policies and the identified issues and should not be taken as Staff's opinion or recommendation.

PROCESS TO DATE

Staff deemed the Applications complete on February 22, 2024. The 90-day period set out in the *Planning Act* before the Owner can appeal to the Ontario Land Tribunal for a non-decision ends on May 22, 2024.

NEXT STEPS

- Statutory Public Meeting is scheduled for April 30, 2024
- Recommendation Report for consideration by the Development Services Committee ("DSC"), if required
- In the event of an approval enactment of the site-specific Zoning By-law Amendment
- Future Consent to Sever application required

BACKGROUND

Subject Lands and Area Context

The 0.28 ha (0.69 ac) Subject Properties each contain a single detached dwelling and have a lot frontage of 30.48 m (100 ft) and lot depth of 45.72 m (150 ft) (see Figure 2). The Owner proposes to sever the Subject Properties into equal parts, demolish the existing single detached dwellings, and construct a new single detached dwelling on each lot.

The immediate surrounding area consists of single detached dwellings. On March 1, 2023, Council approved a Zoning By-law Amendment application to facilitate the creation of five single detached dwellings at 16 Kirk Drive, which is approximately 50 m west of the Subject Properties. The approved lot frontages range from 10.7 m (35.1 ft) to 10.9 m (35.76 ft). Figure 3 shows the surrounding land uses.

The following table summarizes the Proposed Development

Table 1: the Proposed Development (see Figure 4)		
Total Lots/Units	4 lots, each with a new single detached dwelling	
Lot Frontage	15.24 m (50 ft) minimum	
Lot Area	697.07 m ² (7,503.2 ft ²) minimum	
Gross Floor Areas	391 m ² (4,208.7 ft ²)	
Building Height	11.0 m (36.1 feet) maximum	
Setbacks	Front: 9.05 m (29.68 ft); Rear: 17.92 m (58.8 ft); Sides: 1.52 m (5 ft) minimum	

The following table summarizes the Official Plan Information

Table 2: 2014 Official Plan Amendment Information		
Current Designation	'Residential Low Rise'	
Permissions	Permits single detached, semi-detached, townhouses excluding back-to-back townhouses, small multiplex buildings containing three to six units, all with direct frontage along a public street, with a maximum building height of three storeys.	

A Zoning By-law Amendment application is required to permit the Proposed Development

Table 3: Zoning By-law 2150 Information (see Figure 3)		
Current Zone	'Second Density Single Family Residential (R2A)'	
Permissions	Permits single detached dwellings and home occupations.	
Lot Frontage	19.81 m (65 ft) minimum	
Lot Area	724.64 m ² (7,800 ft ²) minimum	
Building Height	7.62 m (25 ft) maximum	
Setbacks	Front: 8.23 m (27 ft); Rear: 10.67 m (35 ft); Sides: 1.8 m (6 ft) minimum	
Proposal	The Proposed Development does not comply with all of the standards set out in Table 3. The Owner proposes to rezone the Subject Properties to the 'Residential Two (R2)' Zone, under By-law 177-96, as amended, and shown in Table 1.	

The Subject Properties are zoned 'Residential Established Neighbourhood Low Rise (RES-ENLR)' under the City's Comprehensive Zoning By-law 2024-19, which is currently under appeal and not inforce. Notwithstanding, amendments would be required to both the in-force By-law 2150 and By-law 2024-19.

Staff identified the following preliminary list of matters that will be assessed through the review of the Application, including other matters and issues, and addressed in a future Recommendation Report to the DSC, if required

a) Conformity and Consistency with Provincial, York Region, and City Official Plan

- i) The appropriateness of the proposed Zoning By-law Amendment to allow the Proposed Development.
- ii) Review of the Proposed Development in the context of the existing policy framework.

b) Parkland Dedication

i) The Application will be reviewed in consideration of the appropriate amount of parkland dedication and/or cash-in-lieu of parkland, and other financial contributions.

c) Allocation and Servicing

i) The availability of water and sanitary servicing capacity for the Proposed Development must be identified and allocated by Council, if the Applications are approved. If

servicing allocation is unavailable, the lands will be zoned with a Holding Symbol, which will be removed once servicing capacity is identified and allocated to the Subject Lands by Council.

d) Review of the Proposed Development will include, but not limited to, the following:

- i) Examination of whether the built form proposed is appropriate.
- ii) Evaluation of the compatibility with existing and planned development within the surrounding area.

e) Required Future Applications

i) If approved, the Owner must submit a Consent to Sever application(s) to create the proposed lots.

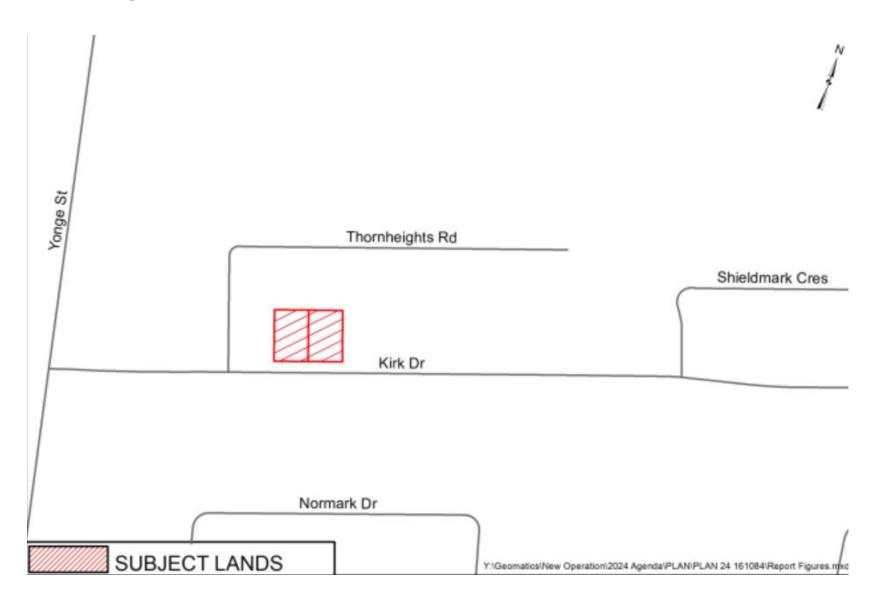
ACCOMPANYING FIGURES:

Figure 1: Location Map Figure 2: Aerial Photo

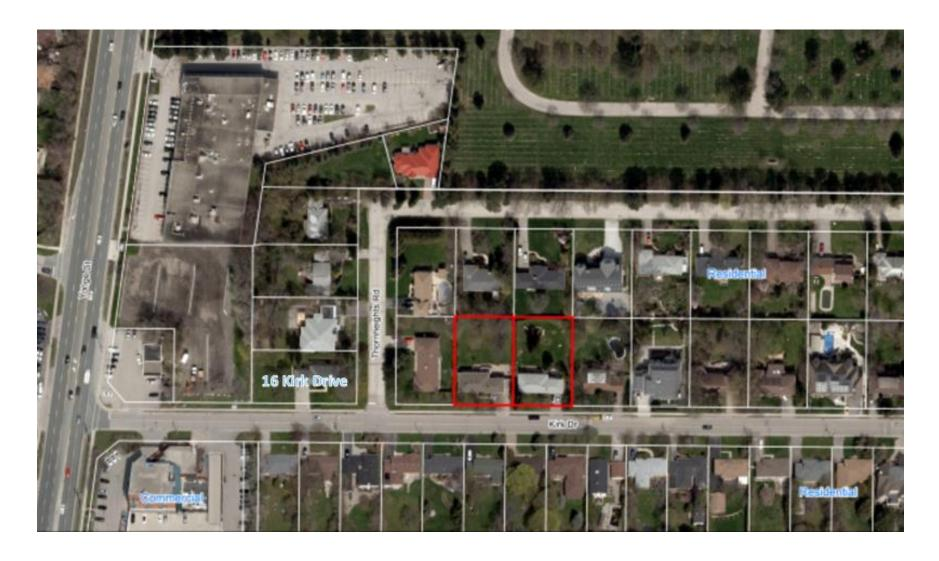
Figure 3: Area Context and Zoning

Figure 4: Proposed Conceptual Site Plan – 28 Kirk Drive Figure 5: Proposed Conceptual Site Plan – 32 Kirk Drive

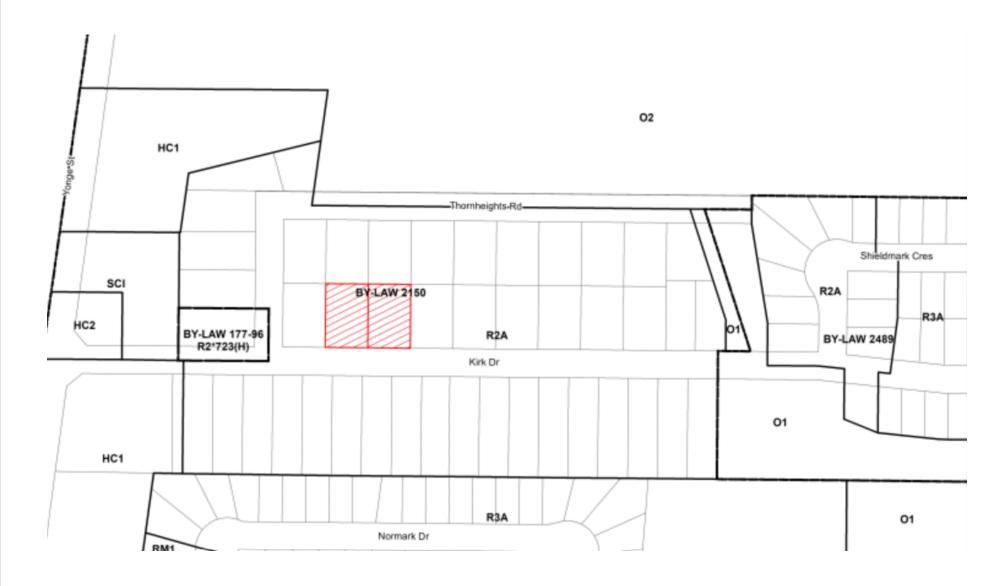
Location Map



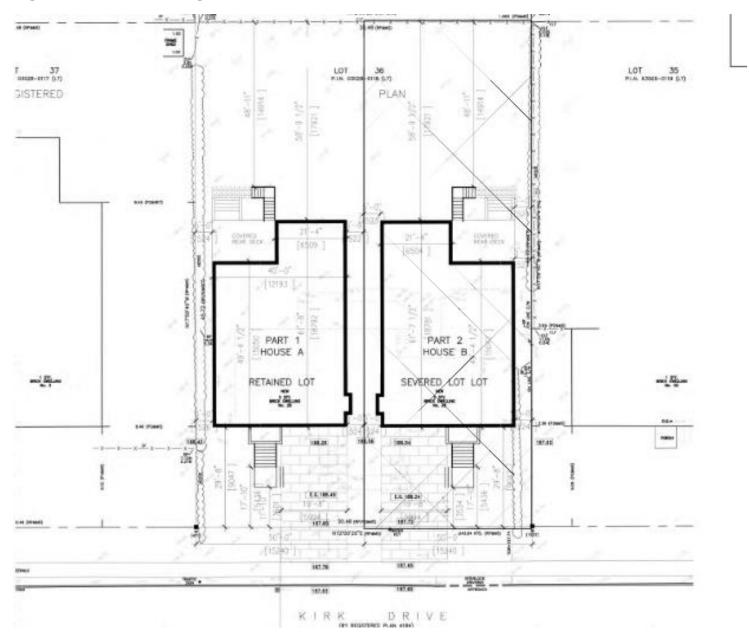
Aerial Photo



Area Context and Zoning



Proposed Conceptual Site Plan – 28 Kirk Drive



Proposed Conceptual Site Plan – 32 Kirk Drive

